# TSS PLANNING FORUM HERITAGE REPORT JULY 2015

Prepared by Lynn Henstock

TABLE OF CONTENTS	Page
Introduction	2
NCC Listed sites database	3
NCC Listed sites highlighted on TSS plan area	4
NCC Historic Parks and Gardens database	5
NCC Historic Parks and Gardens highlighted on TSS plan area	6
NCC Archaeological sites database	7
NCC Archaeological sites highlighted on TSS plan area	8
NCC Non-designated sites database	9
NCC Non-designated sites highlighted on TSS plan area	10
ADC local list of non-designated assets database	11
ADC local list of non-designated assets highlighted on TSS plan area	12
A brief description of the listed and non-designated assets	13
Teversal Conservation area	17
Teversal Pastures SSSI	18
Mining plan	19

### INTRODUCTION

Teversal, Stanton Hill and Skegby have a rich heritage and this report details the associated assets. These include all sites of interest including 'listed'assets, historic parks and gardens, archaeological assets, non-designated assets, conservation area, Sites of Special Scientific Interest (SSSI) and coal mining sites.

I have some photographs if required but have not included these in my report due to the large file size.

I contacted NCC Heritage Record Office and have received a complete record of both 'listed' assets and 'non-designated' assets registered with them. They have also sent a record of archaeological sites and historic parks and gardens. I have extracted all the sites relevant to our mapped area. ADC have also supplied a local assets list showing both locally listed and sites nominated for local listing. As a consultation exercise I contacted several groups and individuals in the area and sought their opinions and suggestions relating to the non-designated assets. I now have a list of **11 new non-designated assets** which need evaluating to identify their eligibility and relevance before they are nominated.

There are **18 NCC listed assets** – I have given a brief description of each one and have produced a database where the 18 assets have been numbered and the corresponding numbers used to identify their location on TSS plan area map. They are highlighted in red

There are **3 NCC historic parks and gardens :** – These are on a database and are numbered and are highlighted on the corresponding TSS plan area in green.

- 1. Skegby Hall gardens (unregistered)
- 2. Teversal Manor gardens (unregistered)

3. A part of Hardwick Park which lies in Teversal, Notts (registered with EH). Sir Francis Molyneux's paddock in Teversal was purchased by the Earl of Devonshire in 1664 together with the 60 fallow deer in it. (Chatsworth archives)

There are **44 NCC archaeological sites** - which I have put on a database and numbered. From the coordinates given on the NCC database I have been able to locate and mark these on the TSS plan area and they are highlighted in orange

**Non-designated assets.** *'Non-designated heritage assets are identified as having a degree of significance meriting consideration in planning decisions but which are not formally designated heritage assets. '* 

The non-designated assets are in 2 parts which are:

1. NCC registered non- designated assets (18) These have been put on a database and numbered and are on a plan showing their location. There is also a brief history of most of the assets.

### 2. ADC list of non-designated sites (47)

This includes: a) sites which are locally listed (32)

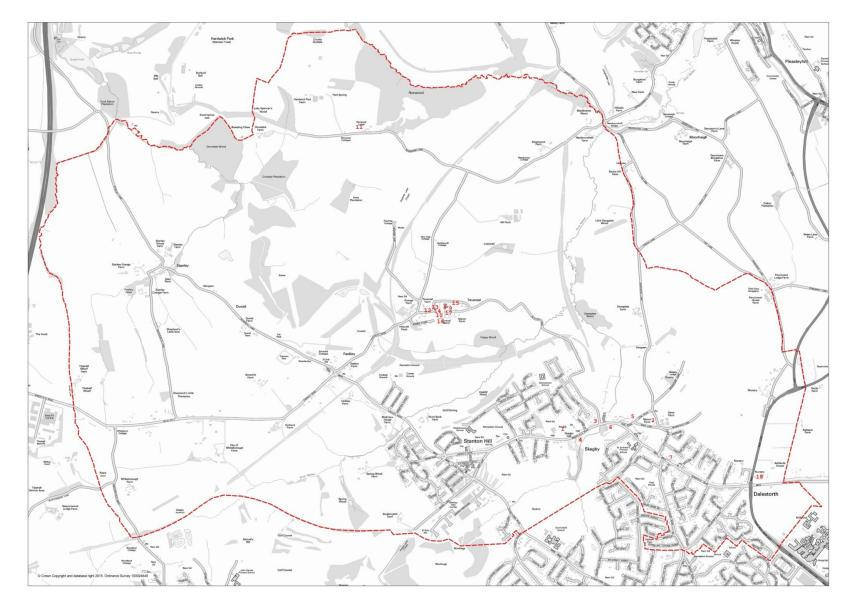
b) sites which have been nominated for local listing (4)

c) sites which have been suggested - but have not yet been nominated for local listing (11)

These have been put on a database and numbered and are on a plan showing their location. There is also a brief history of most of the assets.

### NOTTS COUNTY COUNCIL LISTED SITES DATABASE

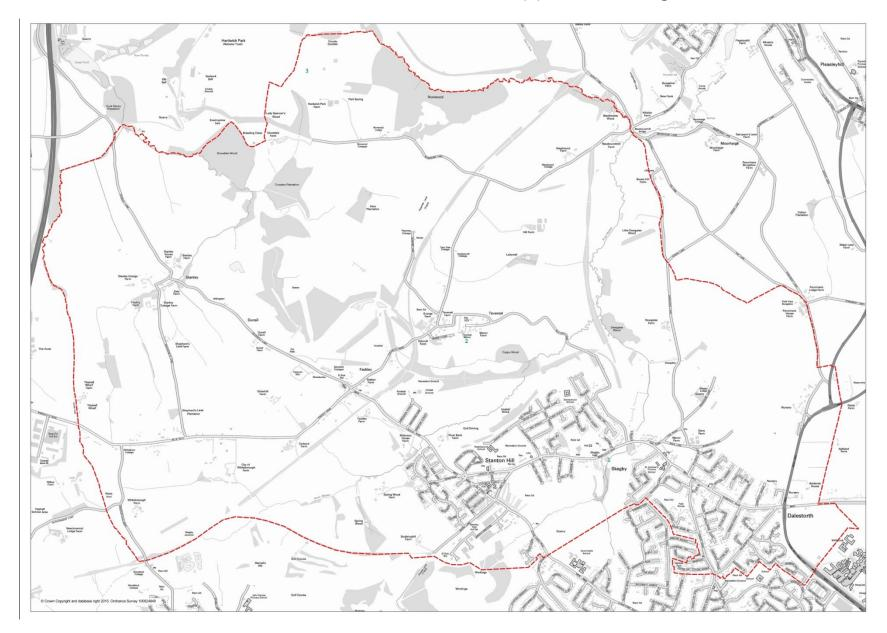
	NOTTS COUNTY COUNCIL LISTED SITES		
	Coloured red on map		
o.on map	Description	Guide to vicinity	Date
1	Church of St Andrew	Mansfield Road, Skegby	C13
2	Manor farmhouse	Low Road, Skegby	C17
3	Skegby pinfold	Mansfield Road, Skegby near Buttery Lany	C18
4	Skegby Hall and gardens	Mansfield Road, Skegby	C18
5	Kruck Cottage Old Road, Skegby		C16
6	Skegby Manor House	Mansfield Road, Skegby opp Buttery Lane	C13
7	Stoneleigh' 215 Mansfield Road, Skegby	Mansfield Road, Skegby near Post Office	C18
8	Church of St Katherine	Teversal village	C12
9	The Old Rectory and adjoining garden wall	Teversal village	C17
10	Teversal Manor	Teversal village	C16
11	Norwood Lodge	Norwood	C18
12	Teversal Farmhouse	Teversal village	C18
13	The Privets	Teversal village	C18
14	School House cottage and adjoining Manor Room	nor Room Teversal village	
15	The Coach House Stable to north of the old rectory	Teversal village	C17
16	Walled Terrace Gardens, Teversal Manor	Teversal village	C17
17	Garages to North East of Teversal Manor	Teversal village	C17
18	Dalestorth House	Fox and Crown crossroads	C18



# NOTTS COUNTY COUNCIL LISTED SITES PLAN (18) – numbered in red

## NOTTS COUNTY COUNCIL HISTORIC PARKS AND GARDENS DATABASE

NOTTS COUNTY COUNCIL HISTORIC PARKS AND GARDENS SITES				
	Coloured green on map			
No.on map Description		Guide to vicinity	Date	
1	Skegby Hall gardens	adj Skegby Hall	shown OS map 1879	
2	Teversal manor gardens	adj Teversal Manor	Sanderson map 1835	
3	Hardwick park - EH registered	adj Hardwick Hall in NW part of Teversal - on Notts/Derbys border	land transferred 1664	



# NOTTS COUNTY COUNCIL HISTORIC PARKS AND GARDENS PLAN (3) - numbered in green

## NOTTS COUNTY COUNCIL ARCHAEOLOGICAL SITES DATABASE

	NOTTS COUNTY COUNCIL ARCHAEOLOGICAL SIT					
	Coloured orange on map	<b>A</b> • • • • • •			<u></u>	
vo.on map	Description	Guide to vicinity	Date	Classification	Grid ref E	Grid ref N
1	Skegby Mill	car boot site	Medieval-modern	Watermill	449500	360950
2	Skegby Manor farm	adj Pond cottage	from 1207	Manor house	449600	36091
3	Medieval bloomery near Skegby church	behind stone wall south of St Andrews church	medieval	Bloomery	449300	36090
1	Kiln site in WE1	Hardwick Park farm area	U	Pottery kiln	447230	363920
5	Flint working site in RLN1	NW of trail off Newnoundmill lane	prehistoric	Lithic working site	449200	36340
6	Deserted medieval village	SSE of Springwood Farm Stanton hill	medieval	Deserted village	447900	36040
7	Church of St Andrew	Skegby	medieval	Church	449250	360970
8	Church of St Katherine	Teversal	from C12	Church	448340	36190
Ð	Elizabethan (aka Kruck) cottage	Old Road Skegby	c.1613	Timber framed house	449750	36100
10	Victorian baths	Teversal	P medieval - mod	baths	448310	361650
11	Quarry	Hucklecroft, Teversal	U	Quarry	448250	362450
12	Fish pond N of Ladywell, Teversal	North east of Teversal village	U	Fishponds	448790	362370
13	Fish ponds, Skegby Hall	Skegby Hall	P medieval	Fishponds (ornamental)	449370	36079
14	Newbound Mill, Teversal	Newboundmill	medieval, P med	Watermill	449453	363243
15	Ford near Newbound Mill	Newboundmill	U	Ford	449460	363240
16	Limestone quarries, Skegby	West of Skegby church	U - mod	Limestone guarry	449100	36100
17	Sewage works, Skegby	West of Healdswood	by 1917	Sewage works	448400	36112
18	Old quarry, Skegby	Back Lane, Skegby	pre 1918	Limestone guarry	449900	36099
19	Spring Wood Cottages	field to west of Stanton Hill	by 1918	House	447380	36056
20	Smithy	opp Carnarvon Arms	by 1918	blacksmiths workshop	447500	361420
21	Brickworks	off Chesterfield Road, Whiteborough	C19	Brickworks	445850	360930
22	Coal mine, SE of fackley farm	off Fackley Road, Teversal	pre 1918	Coal mine	447740	36115
23	Boundary stones	Dovedale Wood, Hardwick park area	U - mod	Boundary stone	446600	36330
24	Silverhill colliery	off Silverhill Lane, Teversal	by 1879	Colliery	447160	36166
25	Limestone quarry	off Chesterfield Road, Whiteborough	U	Limestone guarry	445630	36069
26	Dunsill house	off Silverhill Lane, Teversal	P med - mod	House	446830	36192
27	Windpump	North east of Teversal village	by 1917	Windpump	448900	36238
28	Coal mine	field to west of Stanton Hill	pre 1918	Coal mine	446700	36046
29	Coal mine	field to west of Stanton Hill	pre 1918	Coal mine	446900	360450
	Tramway	off Wharf Road, west of Stanton Hill	C19	Tramway	448100	36070
	Trackway	field to west of Stanton Hill	pre 1918	Trackway	447310	360430
32	Coal mine	field to west of Stanton Hill	pre 1918	Coal mine	447400	360440
33	Coal mine	field to west of Stanton Hill	pre 1918	Coal mine	447580	360650
34	Coal mine	field to west of Stanton Hill	pre 1918	Coal mine	447940	360690
35	Molyneux colliery	off Fackley Road, Teversal	pre 1918	Colliery	447840	360950
36	Coal mine	off Wharf Road, west of Stanton Hill	pre 1918	Coal mine	448070	360770
37	Skegby Old Wharf	off Wharf Road, west of Stanton Hill	pre 1918	Coal depot	448100	360680
38	Limestone guarry	opp. Maypole PH, Skegby	pre 1918	Limestone guarry	450100	36116
39	Limestone quarry and lime kilns	opp. Maypole PH, Skegby	by 1918	Lime kiln	450080	361220
40	Quarry	opp. Maypole PH, Skegby	U	Limestone guarry	449980	361120
41	Possible building in WE3	Hardwick Park area	U	Building	447230	36336
12	Lime kilns	west of Skegby church	P med - mod	Lime kiln (quarry)	449100	36100
43	Sutton Grange House	off Cosgrove Ave/Dalestorth Road	late med - 1993	Building (Grange)	450570	360160
14	Mid C12 pottery kiln, Skegby	rear of 116 Mansfield Road, Skegby	Mid C12	Pottery kiln	449200	36080



# NOTTS COUNTY COUNCIL ARCHAEOLOGICAL SITES PLAN (44) – numbered in orange

### NOTTS COUNTY COUNCIL NON-DESIGNATED ASSETS DATABASE

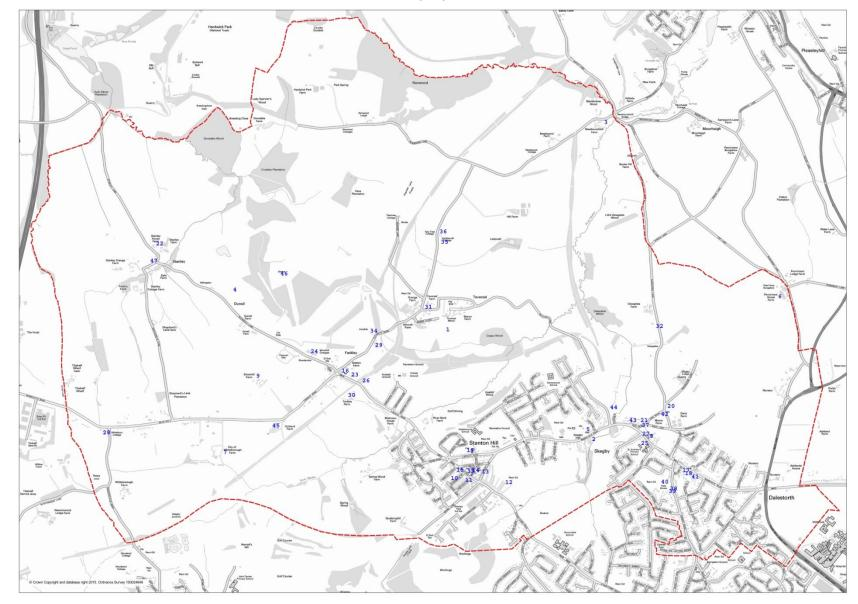
	NOTTS COUNTY COUNCIL NON-DESIGNATED SITES		
	Coloured yellow on map		
No.on map	Description	Guide to vicinity	Date
1	Skegby and Stanton Hill branch library	Mansfield Road, Healdswood	C20
2	Headstone dated 1631, St Katherine's churchyard	St Katherine's churchyard	C17
3	Lime tree cottage	Buttery Lane, Teversal	C19
4	Manor Cottage	Pleasley Road, Teversal village	C18
5	One Ash and adjoining Ashfield Cottage	Buttery Lane, Teversal	
6	1 & 2 The Elms	Pleasley Road, Teversal village	
7	Hillcroft farmhouse	Pleasley Road, Teversal village	
8	Grange bungalow	Pleasley Road, Teversal village	
9	Teversal County Primary School	Pleasley Road, Teversal village	
10	Greystones Terraces	Buttery Lane, Teversal	
11	Manor farmhouse	Buttery Lane, Teversal	
12	The Grange	Pleasley Road, Teversal village	
13	Newboundmill farm	Newboundmill Lane Teversal	Sanderson
14	City of Whiteborough farm	off Wild Hill, Teversal	Chapman
15	Newbound farm	Newboundmill Lane Teversal	Sanderson
16	Penniment house farm	Penniment Lane, Skegby	Chapman
17	Silverhill farm	off Wild Hill, Teversal	Sanderson
18	Buildings adjacent Teversal Manor	near Teversal Manor	C19



# NOTTS COUNTY COUNCIL NON-DESIGNATED ASSETS PLAN (18) – numbered in dark yellow

## ADC LOCAL LIST OF NON-DESIGNATED ASSETS DATABASE

						ļ
	Coloured blue on map					
No.on map	Description	Guide to vicinity		Status	Easting	Northin
1	Baths	South of Teversal Manor, Teversal	Teversal	Locally Listed	448310	36165
2	Fishponds, Skegby Hall	Mansfield Road, Skegby	Skegby	Locally Listed	449370	36079
	Newbound Mill	Newbound Mill Lane, Teversal	Teversal	Locally Listed	449453	
	Dunsill House	Silverhill Lane, Teversal	Teversal	Locally Listed	446830	
	Quaker House	113 Mansfield Road, Skegby	Skegby	Locally Listed	449440	
	Penniment House Farm	Penniment Lane, Skegby/Mansfield border	Mansfield	Locally Listed	450835	
	City of Whiteborough Farm	Wild Hill, Teversal	Teversal	Locally Listed	446604	
	Wesleyan Chapel	Mansfield Road, Skegby	Skegby	Locally Listed	449843	
	Silverhill Farm; Silver Hill	Wild Hill, Teversal	Teversal	Locally Listed	446923	
	Colliery Houses	Co-operative street, Stanton Hill	Stanton Hill	Locally Listed	448339	
	Workmens Club	Institute Street, Stanton Hill	Stanton Hill	Locally Listed	448459	
	The Terraces	Off Stoneyford Road, Stanton Hill	Stanton Hill	Locally Listed	448630	
	Primitive Methodist Chapel	66 Longdon Terrace (New Lane), Stanton Hill	Stanton Hill	Locally Listed	448566	
	General Baptist Church	Albert Street, Stanton Hill	Stanton Hill	Locally Listed	448488	
	9 High Street	9 High Street, Stanton Hill	Stanton Hill	Locally Listed	448488	
	Carnarvon Arms Public House	<b>S</b>		,	448388	
		Fackley Road, Teversal	Teversal	Locally Listed		
	Hall's Yard	276 Mansfield Road	Skegby	Locally Listed	450126	
	Hall's Yard	278 Mansfield Road	Skegby	Locally Listed	450138	
	All Saints Church	Fackley Road, Stanton Hill	Stanton Hill	Locally Listed	448493	
	Breather Pole	Low Road, Skegby	Skegby	Locally Listed	449931	
	The Dovecote	Old Road, Skegby	Skegby	Locally Listed	449740	
	Stanley House Farm	Stanley Lane, Stanley	Teversal	Locally Listed	446115	
	Dame School	Fackley Road, Teversal	Teversal	Locally Listed	447574	
	Silverhill Cottages	Silverhill Lane, Teversal	Teversal	Locally Listed	447276	
	St Andrews School	Mansfield Road, Skegby	Skegby	Locally Listed	449807	
26	Station House - Midland railway	Fackley Road, Teversal	Teversal	Locally Listed	447677	36131
27	Burrow's butchers' house	151 Mansfield Road, Skegby	Skegby	Locally Listed	449802	36096
28	Whiteboro Cottage	Wild Hill, Teversal	Teversal	Locally Listed	445768	36096
29	Wild House - GN stationmasters house	Pleasley Road, Teversal	Teversal	Locally Listed	447785	36160
30	Fackley Farm	Fackley Road, Teversal	Teversal	Locally Listed	447616	36124
31	Telephone Box	Buttery Lane, Teversal village	Teversal	Locally Listed	448146	36185
32	Dawgates Lane (Roman trackway)	Dawgates Lane, Skegby	Skegby	Locally Listed	0	
33	Stables	High Street, Stanton Hill	Stanton Hill	Nominated Site	448472	36063
34	Howlish	Pleasley Road, Teversal	Teversal	Nominated Site	447750	36167
35	Hucklecroft	Pleasley Road, Teversal	Teversal	Nominated Site	448254	36241
36	Yew Tree Cottage	Pleasley Road, Teversal	Teversal	Nominated Site	448257	36242
37	Skegby troughs	Old Road, Skegby	Skegby	Not yet nominated	449769	36098
38	Rifle Volunteer PH	Forest Road, Skegby	Skegby	Not yet nominated	449993	36048
39	White cottage adj Rifle Volunteer	Forest Road, Skegby	Skegby	Not yet nominated		
	Park House	Forest Road, Skegby	Skegby	Not yet nominated		
	Kelham Cottages	Mansfield Road, Skegby	Skegby	Not yet nominated		
	The Maypole PH	Dawgates Lane, Skegby	Skegby	Not yet nominated		
	Church Farm	Mansfield Road, Skegby	Skegby	Not yet nominated		
	Skegby GN station House	Buttery Lane, Skegby	Skegby	Not yet nominated		
	Orchard farm Cottages	Wild Hill, Teversal	Teversal	Not yet nominated		
	Miners statue, Silverhill Woods	Silverhill Woods, Teversal	Teversal	Not yet nominated		
	Hamlet of Stanley	Stanley, Teversal	Teversal	Not yet nominated	446109	3622



# ADC LOCAL LIST OF NON-DESIGNATED ASSETS PLAN (47) -numbered in blue

## A BRIEF DESCRIPTION OF LISTED AND NON-DESIGNATED ASSETS

This list includes a brief description of all listed assets within the TSS plan area and many, but not all, of the non-designated assets.

## LISTED ASSETS IN TEVERSAL, STANTON HILL AND SKEGBY (18)

**Manor Farmhouse, Low Road, Skegby**. Manor farm was built in the 17<sup>th</sup> century as the farmhouse for Skegby manor.

**Kruck Cottage** Kruck cottage dates from at least the 16<sup>th</sup> century and is the oldest occupied domestic dwelling remaining in Skegby

**St Andrews Church** St Andrews Church in its current form dates from 1870 but has many Norman connections and dates from at least this period

**Skegby Pinfold** Skegby Pinfold was used to contain stray animals pending contact with their rightful owners and payment of a fine. It dates from the 18<sup>th</sup> century.

**Skegby Hall and Gardens** Skegby Hall and Gardens were built around 1720 by the Lindley family on the foundations of a much earlier dwelling. The hall has been in continuous occupation.

**Skegby Manor House Skegby** Manor House dates from the early 13<sup>th</sup> century and has seen many changes and uses since that date

**Dalestorth House** The main house is 18 C and was enlarged about 1770. The stone portion to the east is formerly part of the 'Old Cock Inn' (1600 - 1750). In White's directory 1832 it is described as a Ladies Boarding Establishment. For an annual fee of 20 guineas young women could receive instruction on needlework, reading, writing, composition arithmetic and grammar.

Stoneleigh, 215 Mansfield Road Skegby Late C18 house with late C19 alterations

**Teversal farmhouse, Buttery lane** The two storey building dates from the late 18th Century and is constructed of coursed and squared rubble with a bright red pan tiled roof and stone slab verges. The windows are mainly 19th Century casements and glazing bar sashes with projecting architraves.

**The Privets, Buttery Lane** 18th Century Grade II Listed cottage. The cottage is rendered with dark red, gabled and lean to pan-tile roofs and ashlar stone dressings.

**School House Cottage and adjacent Manor Room, Buttery Lane** Originally the property may have been a tithe barn, with a thatch or stone roof. In the 19th century it was converted to a school, with additions in the mid and late 19th Century. School house cottage was where the first school was located and became the home of the schoolmistress when the school moved next door to what is now the Manor Room The building was affected during the past 50 years due to mining subsistence although this has been rectified by the recent refurbishment programme which was completed in 2006.

**Church of St Katherine, Buttery lane** The oldest building in Teversal village is St Katherine's Church. Originally a wooden structure, the current structure is the only Grade I listed building in the settlement and originally dates from the 12th and 13th Centuries although it was fenestrated and refitted around 1684. The original structure of the building is constructed of coursed and squared rubble with lead and slate lean-to and gabled roofs. This is supplemented with Ashlar dressings, coved eaves, and coped gables with kneelers and crosses.

**The Coach House – Stable North of the Old rectory, Buttery Lane** This property once belonged to the Old Rectory. The dwelling is constructed of coursed and square Rubble and contains modern casement windows and skylights.

**The Old Rectory and adjacent garden wall, Buttery Lane** The Old Rectory and the high garden wall which adjoins it are Grade II listed and date from around the late 17th Century, the entry possessing an impressive set of tall gate piers. The property was refenestrated and additions to the building were added in the mid 19th Century. The building is constructed of coursed and squared rubble, partly rendered, with slate roofs and possesses mainly 19th Century sash windows with cornices.

**Norwood Lodge, Newbound Lane** This was once a farmhouse and is now a house. Dated 1738 with early C19 additions. To the south front is a central round headed window and over it a datestone inscribed 'NTA 1738'. Cellar contains salting trough and benches. This building was restored from a derelict state in 1985.

**Teversal Manor Buttery Lane** The Grade II listed Manor has wooden gates which bear the Molyneux family cross. The main building is constructed from coursed and dressed rubble stone with ashlar dressing. In the gable is a small square plaque containing a shield and the date 1764 which indicates that this is one of the oldest sections of the building. The western section of the building dates from 1896. The eastern wing of the house is the oldest in the Manor having a single 17th Century 3 light mullion window on the upper floor.

**Garages to north East of Teversal Manor, Buttery Lane** A Grade II Listed Building (Garages to the North East of Teversal Manor), known locally as the Gate House, is situated to the side of Teversal Manor. This building has been sensitively restored and converted into a dwelling.

**Walled Terrace gardens with steps and gatepiers south of Teversal Manor** 3 walled terrace gardens. Late C17 the walls are roughly 2 metres high around 3 rectangular terraced gardens. The upper terrace has 2 small flights of steps at each corner and on the south side a large flight of steps leading down to the lower terrace. A similar central flight of steps leads down to the bottom terrace, which has a central set of square gatepiers with moulded caps and ball finials supported on ogee bases.

### NON-DESIGNATED HERITAGE ASSETS IN TEVERSAL, STANTON HILL AND SKEGBY

#### <u>SKEGBY</u>

**Skegby Troughs** Skegby troughs are ancient spring fed animal watering troughs thought to have been used by travellers on the toll road that started where Old Road now joins Mansfield Road

St Andrews School St Andrews School was built in 1865 on land donated by Lady Carnarvon.

**The Quaker House** The Quaker House was the home of Elizabeth Hooton, one of the founders of the Quaker movement in England. The house was built in the 17<sup>th</sup> century.

Kelham cottages Kelham cottages were former stables and are thought to be 18<sup>th</sup> century

**Hall's yard** – A pair of stone-built cottages divided by an arched carriage way and probably dating from the 18<sup>th</sup> century. The property was once inhabited by the Hall family after whom the yard was named.

The Rifle Volunteer PH – A building is shown on this site on Sanderson 1835 map and tithe plan

**The Maypole PH** – Built in the early 20<sup>th</sup> century and previously called the White Swan the building stands on the site of an earlier public house

Station House (Skegby) The Great Northern stationmasters house was built in 1897.

**Park House** This was once the home of the late local historian Bill Clay-Dove and is thought to have been built in the 18<sup>th</sup> century

**Dawgates Lane** A Neolithic trackway which in Roman times linked Broxtowe fort, Nottingham to Templeborough fort, Rotherham

#### STANTON HILL

**Cottage on High Street** -with adjoining Victorian buildings on either side. This is said to be the earliest building on Stanton Hill but is not shown on either the Chapman 1774 or Sanderson 1835 map.

**Band Hall – Institute Street** In 1875 one hundred and thirty two houses were built on **Institute Street** and **Co-operative street** for the workmen at the new collieries at Teversal and one was converted into an Institute and Recreation centre.

**Methodist chapel – New Lane** The Primitive Methodist chapel was built on New Lane in 1876 and used until 1908 when a new chapel was built on Albert Street. The old chapel is currently used as a car repair garage

**Baptist Church - Albert Street** The foundation stone of the Baptist church bears a date of 1877. This church is still in use.

All Saints Church – Fackley Road The foundation stone was laid by the Dowager Countess of Carnarvon in 1899 and the church was opened in 1900.

#### **TEVERSAL (OLD VILLAGE) CONSERVATION AREA**

Telephone box - A traditional style red telephone box in local ownership

#### WIDER TEVERSAL AREA INCLUDING HAMLETS

**Carnarvon Arms public house** The Carnarvon Arms PH stands on the crossroads at Fackley and was originally called the Cross Keys before becoming the Carnarvon Arms in 1870. The mid section of the west wing is thought to be early to mid 18<sup>th</sup> century and original beams are still visible. An extension to this wing was made in 1793.

**Midland railway stationmasters house** - Fackley Road Built in 1885 by J Slaters together with the platform and station. This station was renamed Teversal Manor station in 1950 to differentiate between this and the Great Northern station.

**Great Northern railway stationmasters house - Pleasley Road** A large and elegant red brick building. It was built in 1897 together with a small goods yard with one siding and a weighbridge. This station was renamed Teversal East station in 1950 to differentiate between this and the Midland railway station.

**Silverhill Cottages** These were known as 'sinkers' cottages and were built for the workers who sank Teversal and Silverhill pits. They were built in the mid-late 19<sup>th</sup> century.

**Silverhill Farm** The present building was built in 1865 and replaced an earlier building. Lady Carnarvon stayed here whilst renovations were made to Teversal Manor in the 1890's.

Howlish House This property has the distinctive Carnarvon cross and was built late C19

**City of Whiteborough Farm** Buildings are shown on this site on Chapman 1774, Sanderson 1835 and 1841 tithe maps

**Newbound Mill Farm** The farmhouse adjacent to the mill is shown on Sanderson map 1835 and 1841 tithe plan and is believed to date from Elizabethan times

**Orchard farm cottages** The cottages are attached to the current farmhouse but are much earlier. They are stone built and are shown on both Chapman 1774, Sanderson 1835 and 1841 tithe maps and are probably 18<sup>th</sup> century.

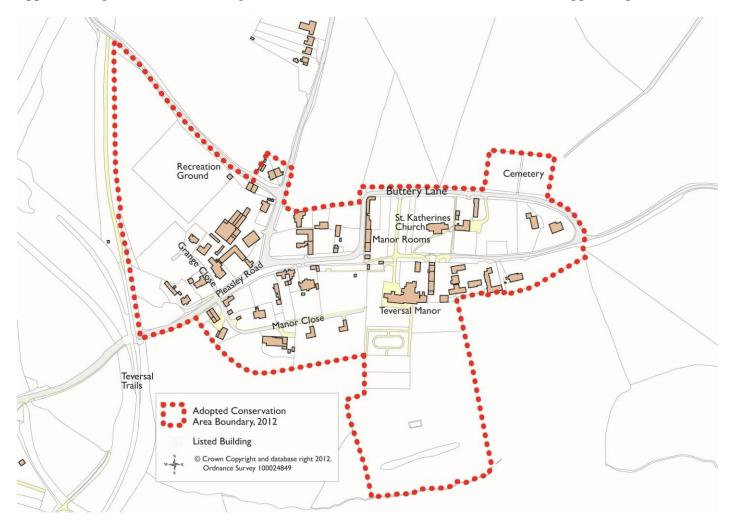
'Testing for gas' statue Commemorative statue on former Silverhill colliery spoil heap

**The hamlet of Stanley** The hamlet of Stanley as a whole should be included as a non-designated heritage asset. There are a number of old farms and barns of varying ages – most of which are now residential properties – which have been renovated in keeping with their surroundings. Whilst most properties have retained some original features there have been some modern additions made. The hamlet has a rural setting and a rich heritage dating from the C12 which should be preserved. Teversal heritage group are currently investigating Stanley - though research is incomplete at this date.

## Teversal Conservation Area appraisal - should be included in full.

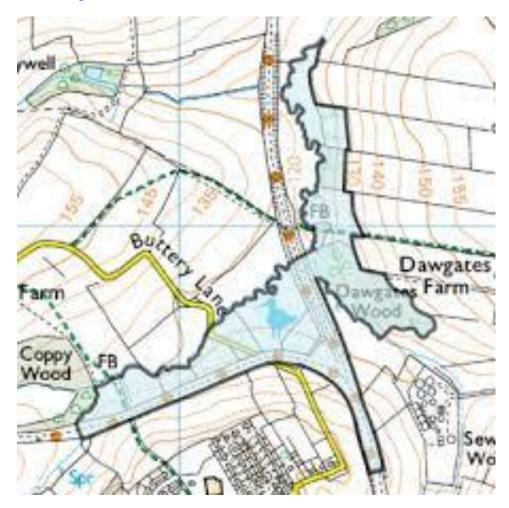
Map: http://www.ashfield-dc.gov.uk/media/454900/teversal\_conservation\_area.pdf

Appraisal: http://www.ashfield-dc.gov.uk/media/454897/teversal\_conservation\_area\_appraisal.pdf



<u>**Teversal Pastures SSSI**</u> Site of Special Scientific interest – this should be noted.

http://www.ashfield-dc.gov.uk/residents/planning,-property-and-housing/forward-planning/environment-and-conservation/sites-of-special-scientific-interest.aspx



### Mining in the Meden Valley

Plan showing the Skegby (Meden Valley) pits drawn by Robert Bradley –mining surveyor and historian.

